



Map 17

Eastern rainbowfish

Melanotaenia splendida splendida

Legend

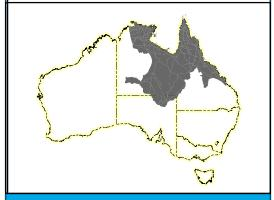
Common name, Year

Eastern rainbowfish, no year specified

Natural Distribution



Eastern rainbowfish



Data Source: Geoscience Australia (Base Map), various government departments and literature. See document for details.

Sinclair Knight Merz Pty. Ltd. (SKM) has prepared this document for the use of the Department of the Environment Water, Heritage and the Arts in accordance with the usual care and thoroughness of the consulting profession. It is based on generally accepted practices and standards at the time it was prepared. No other warranty, expressed or implied, is made as to the information included. It is prepared in accordance with the scope of work and terms of reference outlined for this project.

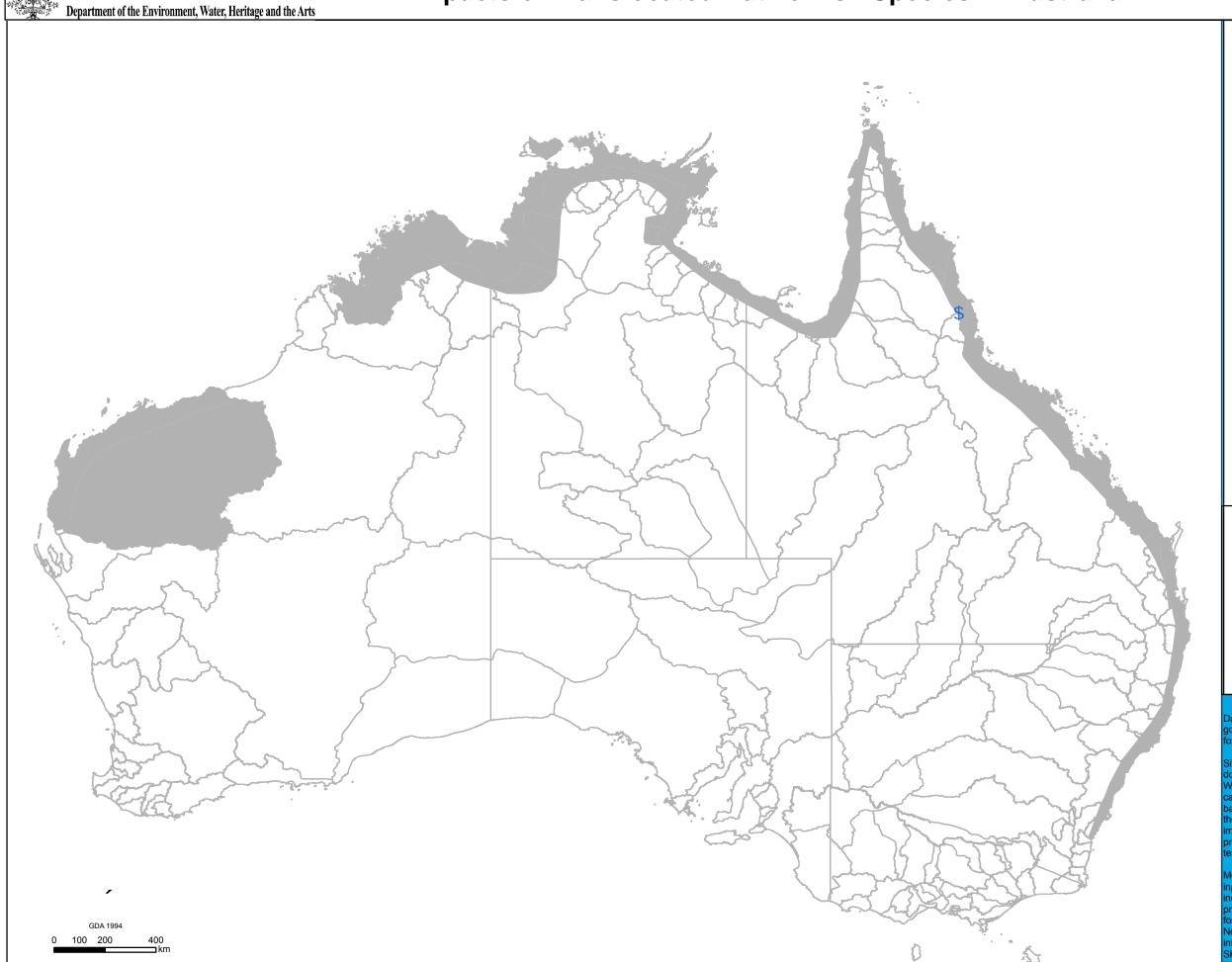
Methodologies used to compile the information may require input from sources outside SKM. SKM has made no independent verification of this information beyond the project terms of reference and assumes no responsibility or resultant inaccuracies or omissions. No indications were found during the project that information contained in the document was provided to SKM was false.

I:\VWES\Projects\VW03862\Technical\spatial\arcmap\eastern_rainbowfish.mxd. Created: 31-10-2007



Impacts of Translocated Native Fish Species in Australia





Map 18

Empire gudgeon

Hypseleotris compressa

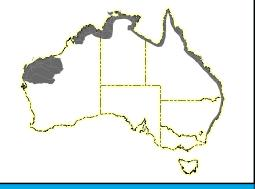
Legend

Common name, Year

\$ Empire gudgeon, no year specified

Natural Distribution

Empire gudgeon

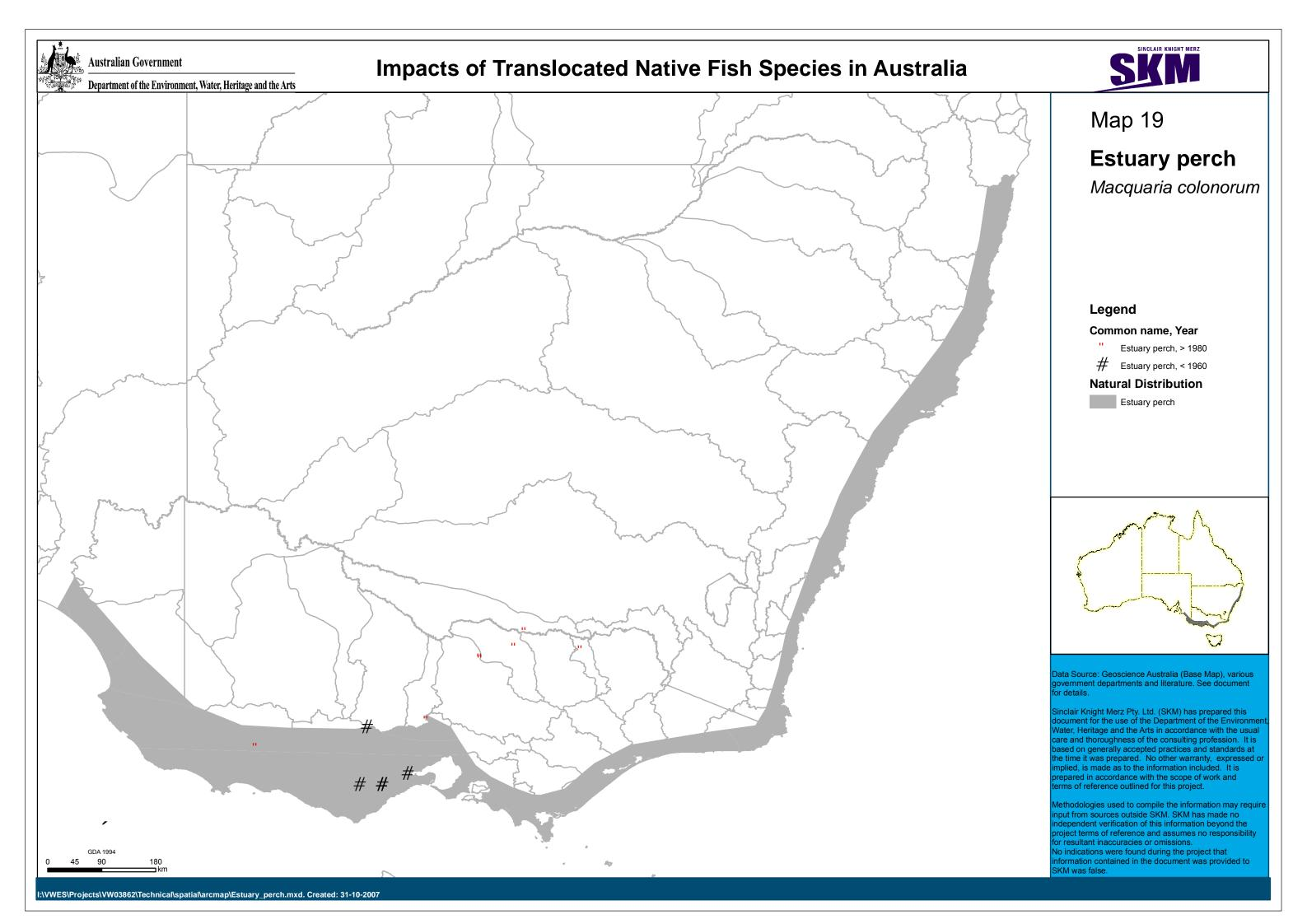



Data Source: Geoscience Australia (Base Map), various povernment departments and literature. See document

nclair Knight Merz Pty. Ltd. (SKM) has prepared this ater, Heritage and the Arts in accordance with the usua are and thoroughness of the consulting profession. It is ased on generally accepted practices and standards at the time it was prepared. No other warranty, expressed or applied, is made as to the information included. It is epared in accordance with the scope of work and rms of reference outlined for this project.

put from sources outside SKM. SKM has made no dependent verification of this information beyond the ect terms of reference and assumes no responsibility or resultant inaccuracies or omissions. lo indications were found during the project that information contained in the document was provided to

. !:\VWES\Projects\VW03862\Technical\spatial\arcmap\Fly_specked_hardyhead .mxd. Created:31-10-2007





Impacts of Translocated Native Fish Species in Australia





Fire-tailed gudgeon

Hypseleotris galii

Legend

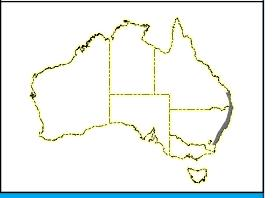
Common name, Year

Fire-tailed gudgeon, no year specified

Natural Distribution



Fire-tailed gudgeon



Data Source: Geoscience Australia (Base Map), various government departments and literature. See document for details.

Sinclair Knight Merz Pty. Ltd. (SKM) has prepared this document for the use of the Department of the Environment Water, Heritage and the Arts in accordance with the usual care and thoroughness of the consulting profession. It is based on generally accepted practices and standards at the time it was prepared. No other warranty, expressed or implied, is made as to the information included. It is prepared in accordance with the scope of work and terms of reference outlined for this project.

Methodologies used to compile the information may require input from sources outside SKM. SKM has made no independent verification of this information beyond the project terms of reference and assumes no responsibility or resultant inaccuracies or omissions. No indications were found during the project that information contained in the document was provided to SKM was false.

