

Map 22

Flathead gudgeon

Philypnodon grandiceps

Legend

Common name, Year

? Flathead gudgeon, 1960-1980

Natural Distribution

Flathead gudgeon

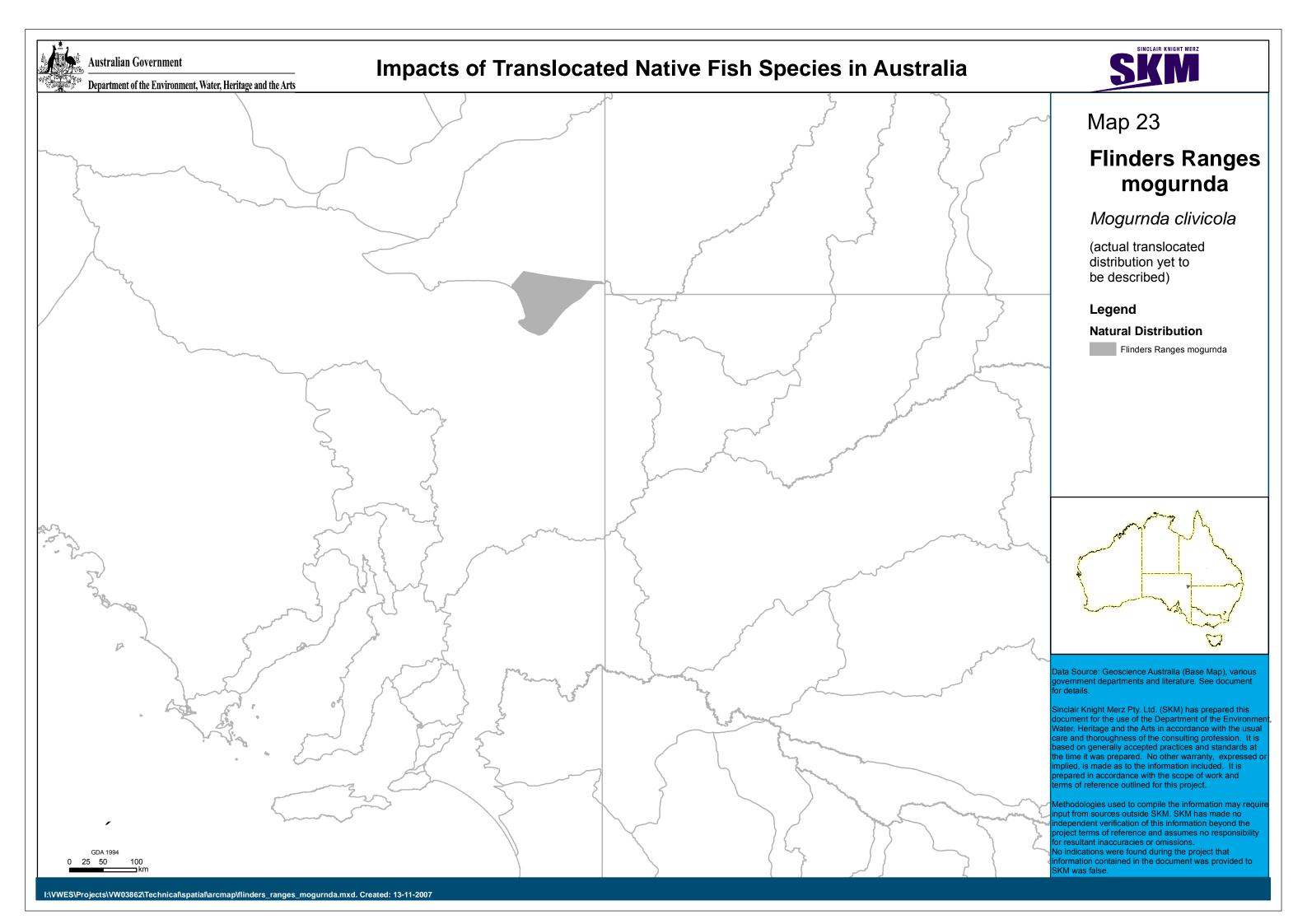


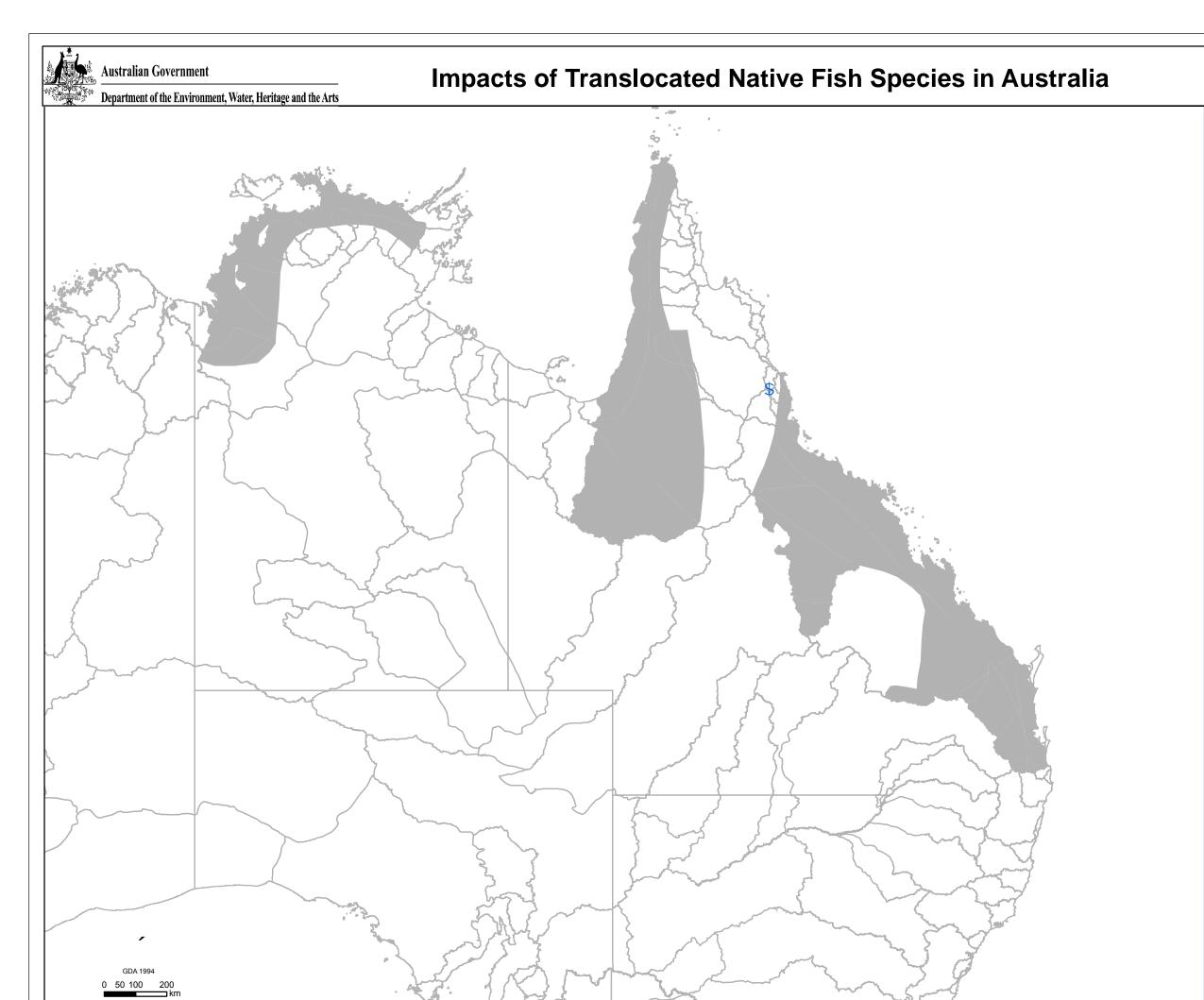
Data Source: Geoscience Australia (Base Map), various government departments and literature. See document for details.

Sinclair Knight Merz Pty. Ltd. (SKM) has prepared this document for the use of the Department of the Environment Water, Heritage and the Arts in accordance with the usual care and thoroughness of the consulting profession. It is based on generally accepted practices and standards at the time it was prepared. No other warranty, expressed or implied, is made as to the information included. It is prepared in accordance with the scope of work and terms of reference outlined for this project.

Methodologies used to compile the information may require input from sources outside SKM. SKM has made no independent verification of this information beyond the project terms of reference and assumes no responsibility or resultant inaccuracies or omissions.

No indications were found during the project that information contained in the document was provided to SKM was false.







Map 24

Fly-specked hardyhead (northern form)

Craterocephalus stercusmuscarum stercusmuscarum

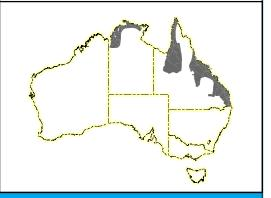
Legend

Common name, Year

Fly-specked hardyhead, no year specified

Natural Distribution

Fly-specked hardyhead



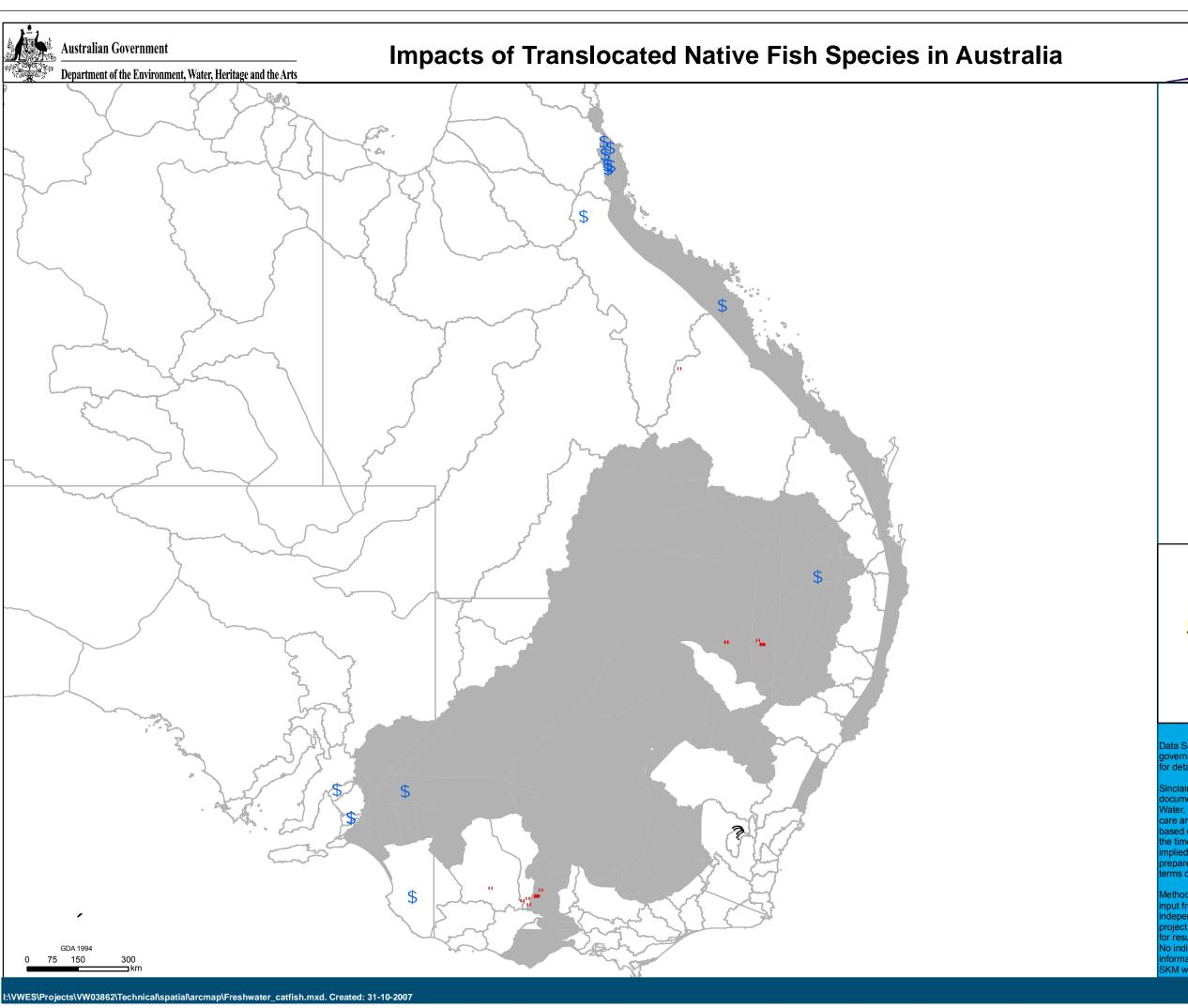
ata Source: Geoscience Australia (Base Map), various vernment departments and literature. See document

nclair Knight Merz Pty. Ltd. (SKM) has prepared this ater, Heritage and the Arts in accordance with the usual ire and thoroughness of the consulting profession. It is ased on generally accepted practices and standards at e time it was prepared. No other warranty, expressed or oplied, is made as to the information included. It is epared in accordance with the scope of work and ms of reference outlined for this project.

put from sources outside SKM. SKM has made no dependent verification of this information beyond the ect terms of reference and assumes no responsibility or resultant inaccuracies or omissions.

Io indications were found during the project that formation contained in the document was provided to

I:\VWES\Projects\VW03862\Technical\spatial\arcmap\Fly_specked_hardyhead .mxd. Created: 31-10-2007





Map 25

Freshwater catfish

Tandanus tandanus

Legend

Common name, Year

- Freshwater catfish, > 1980
- ? Freshwater catfish, 1960-1980
- Freshwater catfish, no year specified

Freshwater catfish



Data Source: Geoscience Australia (Base Map), various government departments and literature. See document for details

Sinclair Knight Merz Pty. Ltd. (SKM) has prepared this document for the use of the Department of the Environment Water, Heritage and the Arts in accordance with the usual care and thoroughness of the consulting profession. It is based on generally accepted practices and standards at the time it was prepared. No other warranty, expressed or implied, is made as to the information included. It is prepared in accordance with the scope of work and terms of reference outlined for this project.

Methodologies used to compile the information may require input from sources outside SKM. SKM has made no independent verification of this information beyond the project terms of reference and assumes no responsibility or resultant inaccuracies or omissions.

No indications were found during the project that information contained in the document was provided to SKM was false.