



Map 41

Mangrove Jack

Lutjanus argentimaculatus

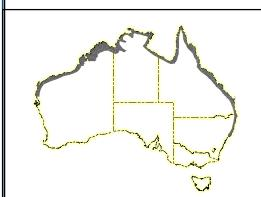
Legend

Common name, Year

- Mangrove Jack, > 1980
- S Mangrove Jack, no year specified

Natural Distribution

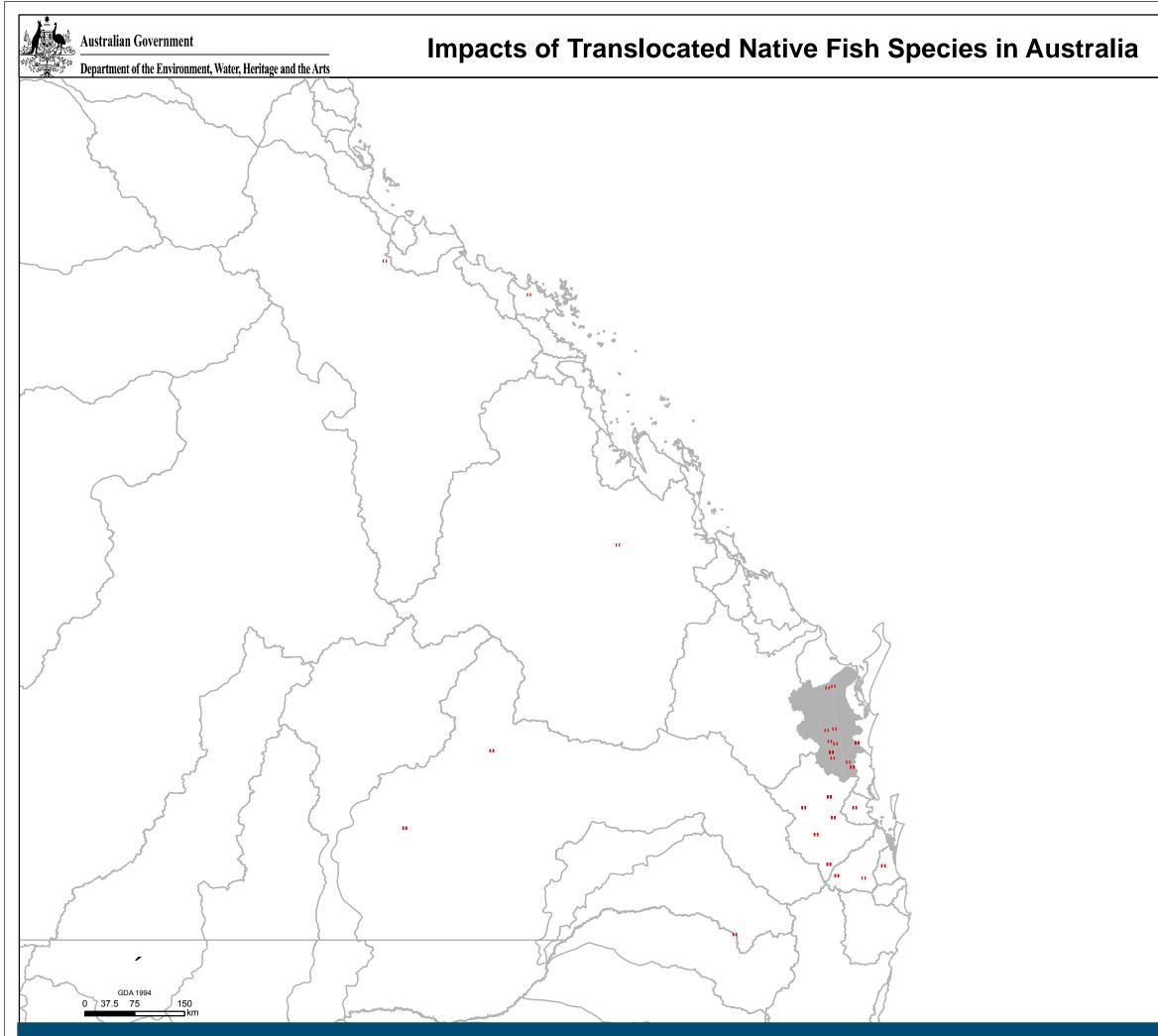
Mangrove Jack



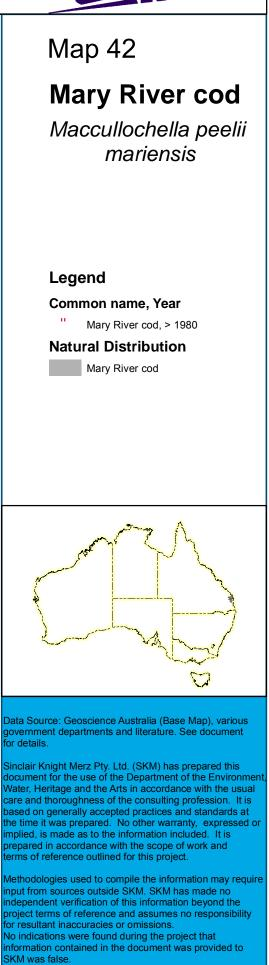
Data Source: Geoscience Australia (Base Map), various government departments and literature. See document for details.

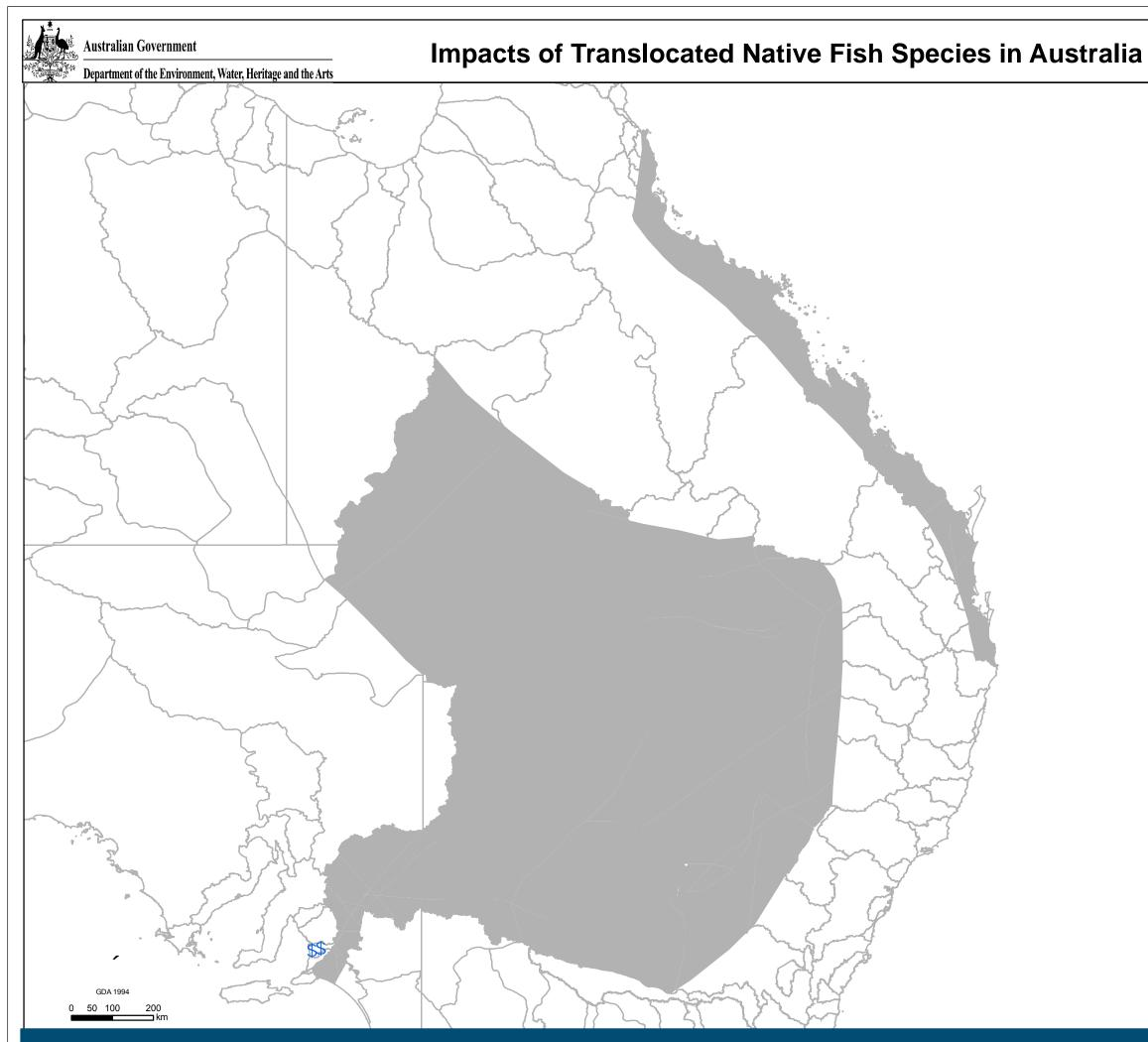
Sinclair Knight Merz Pty. Ltd. (SKM) has prepared this document for the use of the Department of the Environment Water, Heritage and the Arts in accordance with the usual care and thoroughness of the consulting profession. It is based on generally accepted practices and standards at the time it was prepared. No other warranty, expressed or implied, is made as to the information included. It is prepared in accordance with the scope of work and terms of reference outlined for this project.

Methodologies used to compile the information may require input from sources outside SKM. SKM has made no independent verification of this information beyond the project terms of reference and assumes no responsibility for resultant inaccuracies or omissions. No indications were found during the project that information contained in the document was provided to SKM was false.

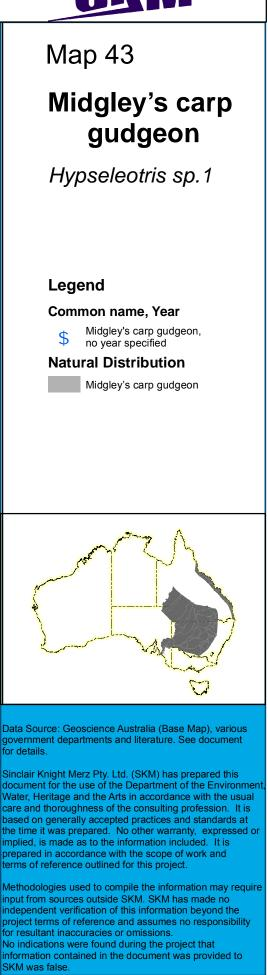


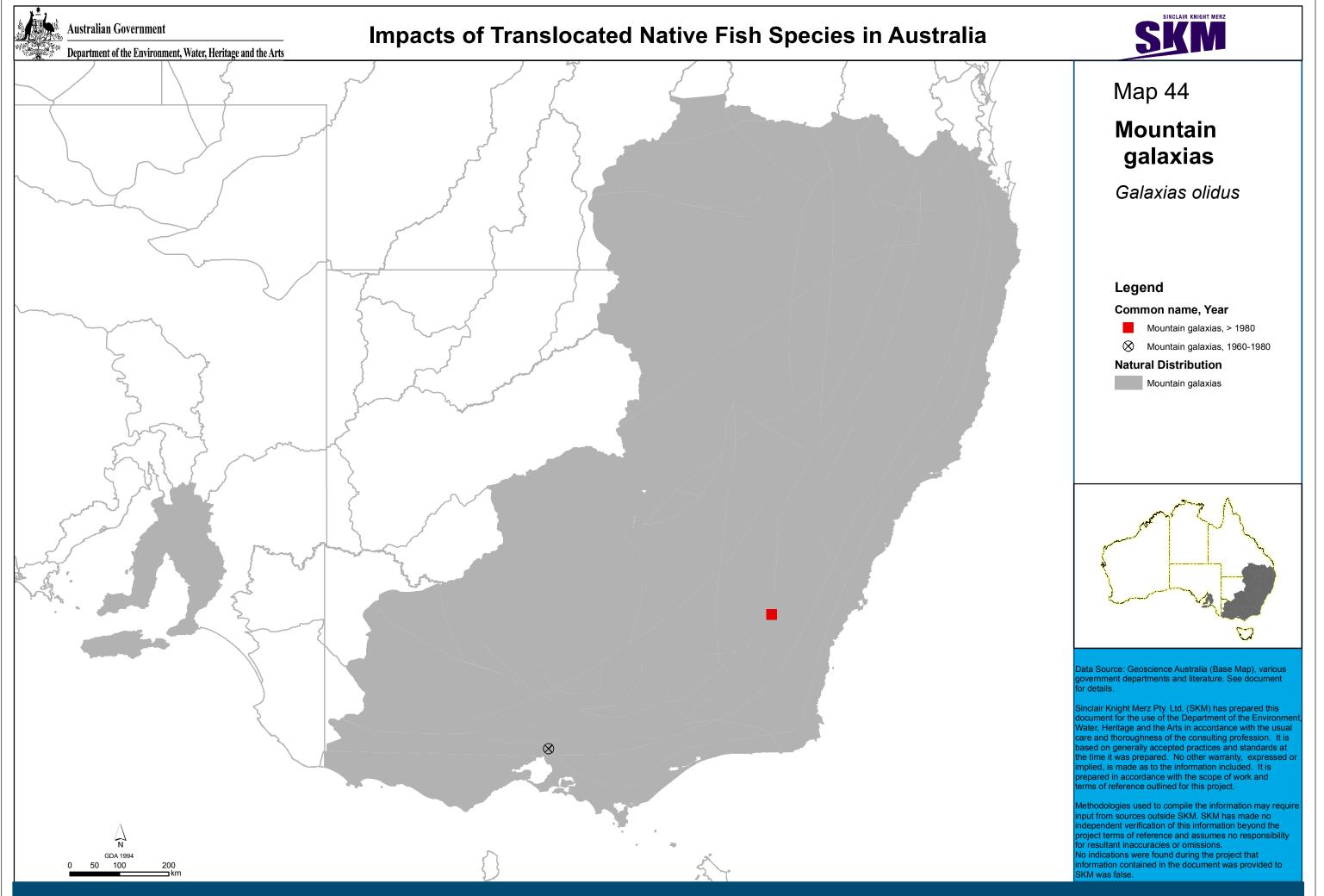










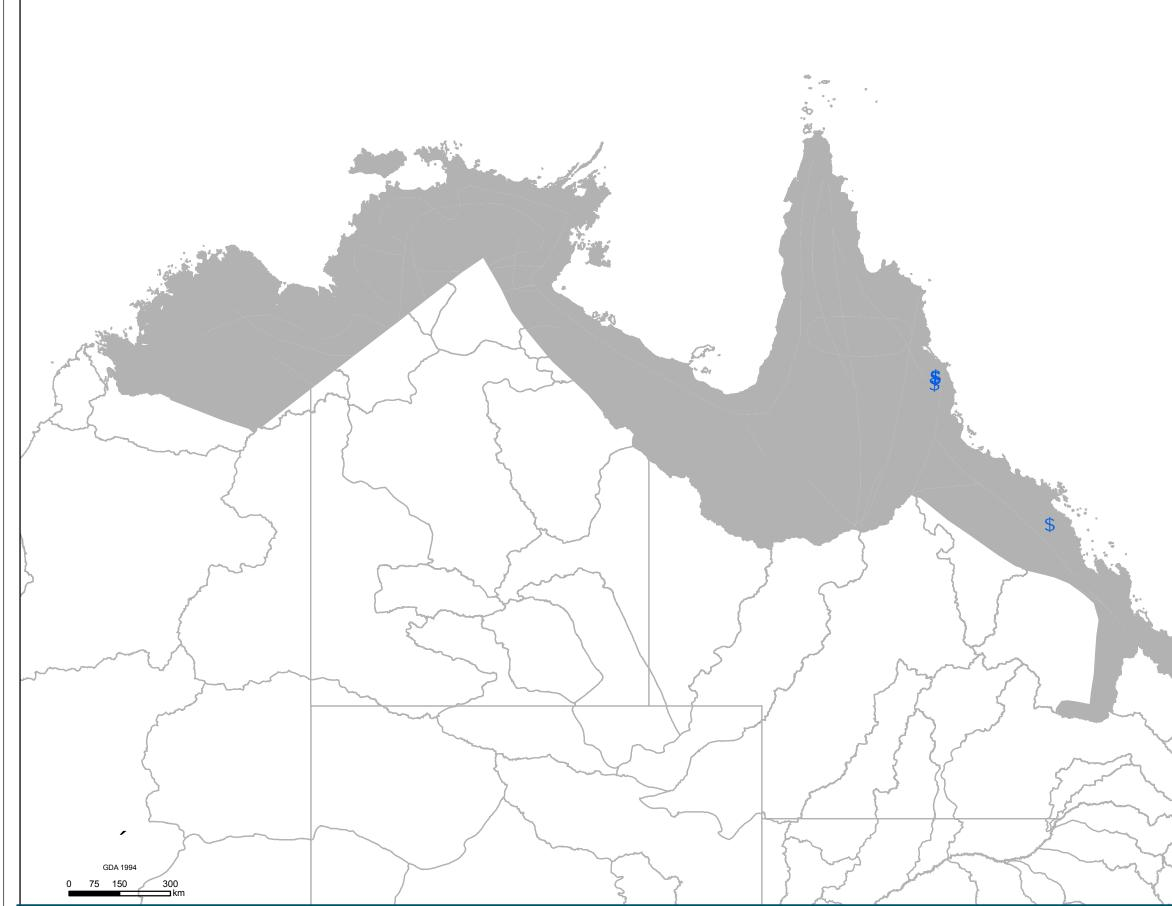




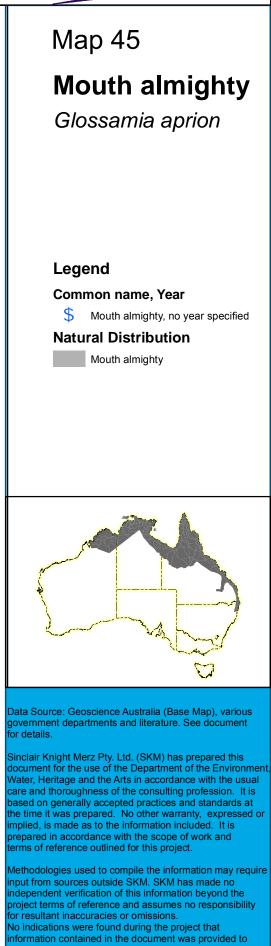
Australian Government

Impacts of Translocated Native Fish Species in Australia

Department of the Environment, Water, Heritage and the Arts









KM was false.